Committee Budget for Fiscal Years Ending 2022 & 2023



April 13, 2021

Ian Achimore Senior Watershed Manager Santa Ana Watershed Project Authority



Projects/Grants that Go Into PA 22 Budget





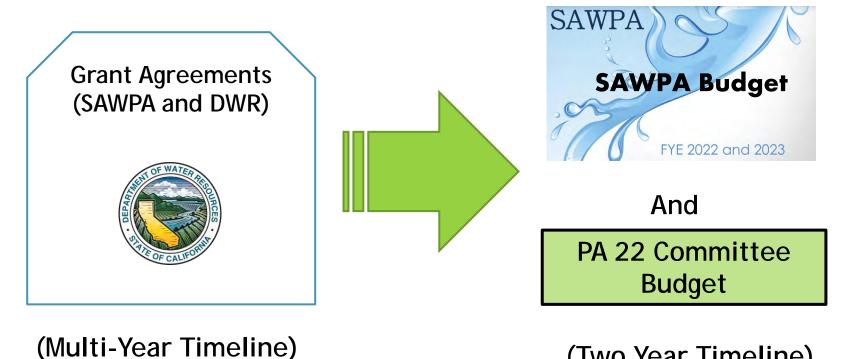


Relation to SAWPA Commission Budget

- ► PA 22 budget required per Section 10 of Project Agreement,
- ► PA 22 budget is also inserted into SAWPA two-year budget,
 - SAWPA two-year budget to be considered by Commission on April 20, 2021.
 - Specific PA 22 budget does not require separate approval by SAWPA member agency boards.



Prop 84 & Prop 1 Grants: Origin of \$ Values in Committee Budget




(Two Year Timeline)

Separate Documents for Grant



Purpose

Transfer grant funding and track local match



Purpose

Committee makes management decision on project

Enhanced Watershed-Wide Decision Support Tool

- Scope: Estimate outdoor water budgets at the parcel level for retail and wholesale water agencies in the Santa Ana River Watershed, South OC and the southern portions of EMWD/WMWD.
- Budgets will be disseminated through a tool that will allow retail water agencies to compare their water usage to the budget.
- Expenses:
 - SAWPA project management,
 - Aerial Imagery acquisition,
 - Web-based tool development.





- Scope: Create dedicated landscape meter service areas (and updated vegetation measurements where needed).
- Budgets will be disseminated through a tool that will allow retail water agencies to compare their water usage to the budget.
- Expenses:
 - SAWPA project management, quality control process and committee management,
 - Quantum Spatial Contract (sub-consultants: Eagle Aerial and Waterfluence).

Note: Woodard and Curran (W&C) are shown in the budget as they are the overall project management consultant for SARCCUP (water conservation, water bank, and habitat)

Proposed Budget (Prop 1 Support Tool)

Revenues

	Current I wo	rear buuget	Fropose	u buuget
Budget Line Item	FYE 2020	FYE 2021	FYE 2022	FYE 2023
Prop 1 Grant	\$160,667	\$321,334	\$179,384	\$240,751
Prop 1 Participant Fees	\$160,667	\$321,334	\$472,224	\$20,955
TOTAL	\$542,788	\$642,668	\$651,608	\$261,706

Expenses

•		Cullent I wo	Teal Buuget "	Fropose	u Buuget
	Budget Line Item	FYE 2020	FYE 2021	FYE 2022	FYE 2023
	SAWPA Labor (Prop 1 Related)	\$0	\$0	\$106,340	\$103,826
	Aerial Imagery Products Consultants	\$290,134	\$580,266	\$545,268	\$157,880
	TOTAL	\$290,134	\$580,266	\$651,608	\$261,706

Proposed Rudget

^{*}Revenues #expenses as Prop 1 grant was not secured at time of budget development.

Proposed Budget (Prop 84 SARCCUP)



Revenues	Current Two	Year Budget	Propose	d Budget *
Budget Line Item	FYE 2020	FYE 2021	FYE 2022	FYE 2023
Prop 84 Grant	\$455,144	\$515,850	\$337,313	\$136,370
Participant Fees	\$503,990	\$463,292	\$433,512	\$160,000
TOTAL	\$959,134	\$979,142	\$770,825	\$296,370
Expenses		Year Budget	1	d Budget *
Budget Line Item	FYE 2020	FYE 2021	FYE 2022	FYE 2023
SAWPA Labor	\$294,251	\$355,868	\$139,978	\$154,310
W&C Project Mgmt Consulting	\$257,114	\$215,505	\$170,000	\$160,000
Legal Fees	\$0	\$0	\$1,300	\$1,300
SARCCUP Water Use Efficiency Consultants/Partners	\$407,769	\$407,769	\$459,547	\$367,637
Quantum Spatial (in FYE 2022	\$332,093	\$332,093	\$459,547	\$367,637
OC Coastkeep	per \$75,677	\$75,677	\$0	\$0
TOTAL	\$959,134	\$979,142	\$770,824	\$683,247

^{*}Revenues ≠ expenses in FYE 2023 as reserves will be utilized for expenses.

Combined Revenues & Expenses

TOTAL

Revenues

Budget Line Item FYE 2022 FYE 2020 FYE 2021 FYE 2023 Grant \$615,811 \$837,184 \$516,696 \$377,121 Participant Fees \$664,657 \$784,626 \$905,736 \$180,955 **TOTAL** \$1,280,468 \$1,621,810 \$1,422,432 \$558,076 **FYE 2023 FYE 2020 FYE 2021 FYE 2022 Budget Line Item** SAWPA Labor \$294,251 \$246,317 \$258,135 \$355,868 **Legal Fees** \$0 \$0 \$1,300 \$1,300 **Consulting/Partners** \$1,203,541 \$955,018 \$1,174,815 \$685,517 \$290,134 \$545,268 \$157,880 Aerial Imagery Products (Prop 1/USBR) \$580,266 W&C Project Management (SARCCUP) \$257,114 \$170,000 \$215,505 \$160,000 Quantum Spatial (SARCCUP)* \$459,547 \$332,093 \$332,093 \$367,637 \$0 \$0 \$75,677 Orange County Coastkeeper (SARCCUP) \$75,677

\$1,249,269

\$1,559,409

\$1,422,432

\$944,953

Current Two Year Budget

Proposed Budget

Expenses

*Before FYE 2022, budget reflects water rate implementation. Current Budget:
Revenues ≠expenses
as Prop 1 grant was
not secured at time
of budget
development.

FYE 2023: Revenues

≠ expenses as

reserves will be

utilized for

expenses.

Combined Totals - Comparison to Actual Spending

Revenues

	Adopted	Adopted	Actual ^	Projected "
Budget Line Item	FYE 2020	FYE 2021	FYE 2020	FYE 2021
Grant	\$615,811	\$837,184	\$166,668	\$110,122
Participant Fees	\$664,657	\$784,626	\$503,990	\$543,292
TOTAL	\$1,280,468	\$1,621,810	\$670,658	\$653,414

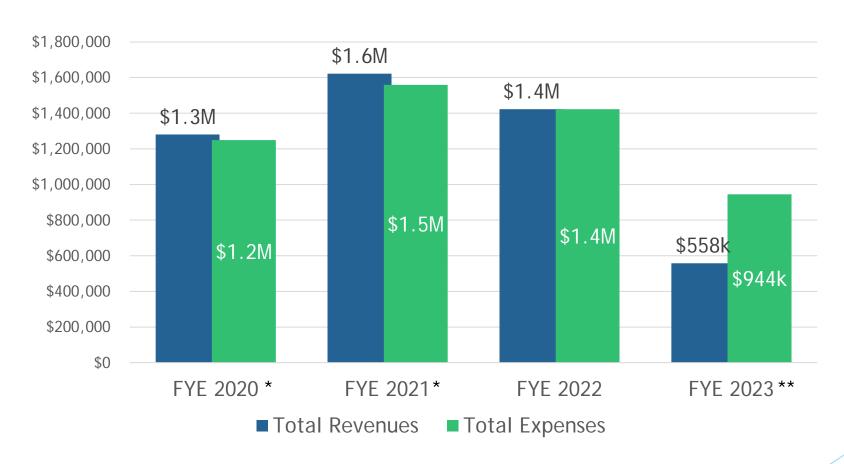
Expenses

	Adopted	Adopted	Actual *	Projected*
Budget Line Item	FYE 2020	FYE 2021	FYE 2020	FYE 2021
SAWPA Labor	\$294,251	\$355,868	\$69,131	\$85,122
Legal Fees	\$0	\$0	\$0	\$1,340
Consulting/Partners	\$955,018	\$1,203,541	\$154,973	\$171,361
Aerial Imagery Products (Prop 1/USBR)	\$290,134	\$580,266	\$0	\$0
W&C Project Management (SARCCUP)	\$257,114	\$215,505	\$154,973	\$79,452
Quantum Spatial (SARCCUP)	\$332,093	\$332,093	\$0	\$91,909
Orange County Coastkeeper (SARCCUP)	\$75,677	\$75,677	\$0	\$0
TOTAL	\$1,249,269	\$1,559,409	\$224,104	\$257,823

Current Budget:
Revenues ≠expenses
as Prop 1 grant was
not secured at time
of budget
development.

^{*}Different than adopted budgets due to changes in project scopes and subsequent approval from DWR.

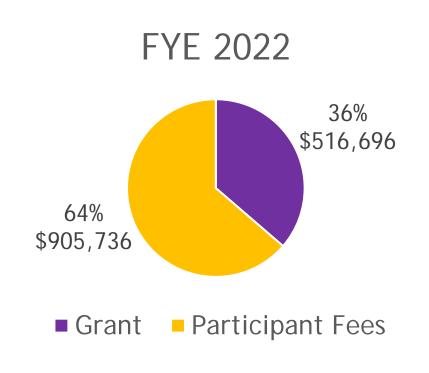
Combined Totals - Revenues and Expenses

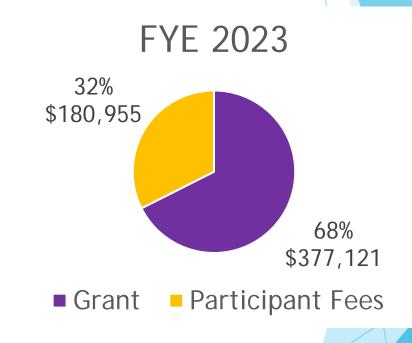


^{*}Revenues ≠expenses as Prop 1 grant was not secured at time of budget development.

^{**}Revenues ≠ expenses as reserves will be utilized for expenses.

Revenue-Split for Proposed Budget

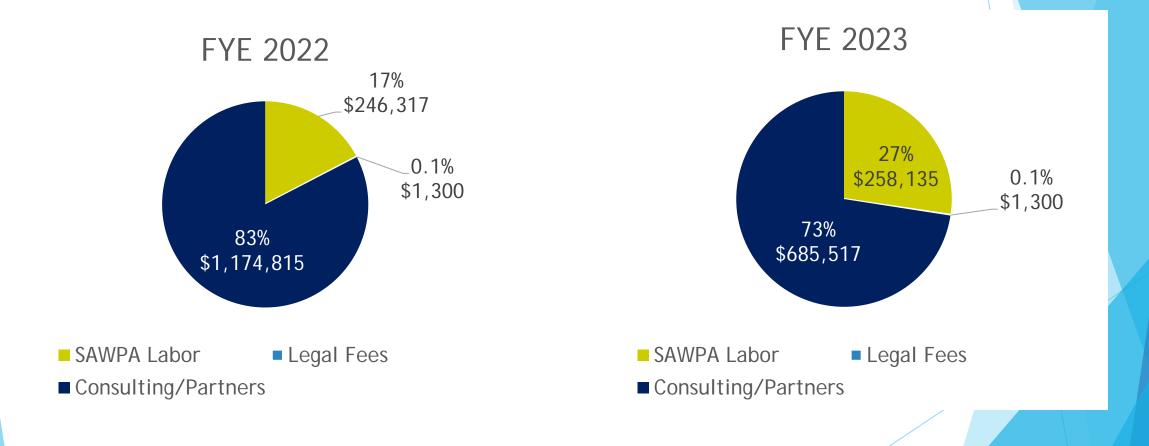




Grant funds: Consultants, SAWPA staff (Committee management).

Participant Fees fund: Consultants, Legal Fees, SAWPA staff (for project management)

Expense-Split for Proposed Budget



Recommendation

It is recommended that the Committee adopt the PA 22 Committee Budget for Fiscal Years Ending 2022 and 2023.







Approval of Contract for 2021 Upper Watershed Aerial Imagery

Ian Achimore | Senior Watershed Manager
PA 22 Committee | Agenda Item 4.B.
April 13, 2021



Recommendation

Authorize the General Manager to execute a contract with Geophex Ltd. In the amount of \$210,353.

Overall Project Scope

Formal Project Name: Enhancements to Watershed-Wide Water Budget Decision Support Tool

- ► Task 1 Imagery: Evaluate and acquire imagery to evaluate landscape for the entire urbanized Santa Ana River Watershed and South Orange County.
- ► Task 2 Landscape Analysis: Measure landscapes to provide water budgets to retail agencies to support the achievement of water efficiency targets prescribed by the State.
- ► Task 3 Decision Support Tool: Deploy tool to enable retail agencies to analyze customer water use data to assess customer efficiency, target water over use, and serve as a mechanism for customer outreach.

Previous PA 22 Committee Action Related to Project

Meeting Date	Committee Action
March 2019	Approval of: 1) Application submission to Bureau of Reclamation for \$597,500 in-kind staff time partnership, 2) Application submission to DWR for \$500,000 Prop 1 IRWM Round 1 grant funding.
July 2020	Approval of cost share for upper watershed SAWPA member agencies using formula.
February 2021	Consider approval of RFP for upper watershed imagery and elevation measurements.

Funding for Project

Prop 1 IRWM Grant	Reclamation Support	Cost Share*	Total Cost
\$500,000	\$597,500	\$631,207	\$1,728,707

*For upper watershed and Orange County

Past PA 22 Committee Discussion

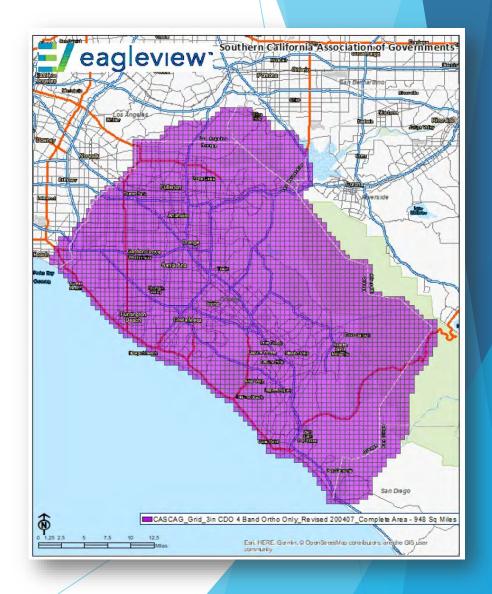
- At July 2020 meeting, PA 22 Committee agreed to proportional share the cost for upper watershed aerial imagery.
- Proportions based on values of these three categories within their wholesale service areas:
 - Population,
 - 2. Square mileage and
 - 3. Parcel amount.

29%
22%
21%
29%
100%

^{*}OCWD is not shown as they are acquiring imagery through the Southern California Association of Governments (SCAG) for Orange County's portion of watershed.

Orange County Imagery Status

- > 3-inch resolution imagery produced by Eagle View via contract with Southern California Association of Governments (SCAG),
- ► Final GEOTIFF files available for analysis by SAWPA and partner Bureau of Reclamation in July 2021, and
- ► Effort funded, in part, by OCWD and MWDOC.
 - Not funded by Proposition 1 or USBR partnership, but the 3-inch data is available to SAWPA to implement the Enhanced Decision Support Tool Project.



Purpose of 2021 Upper Watershed Imagery

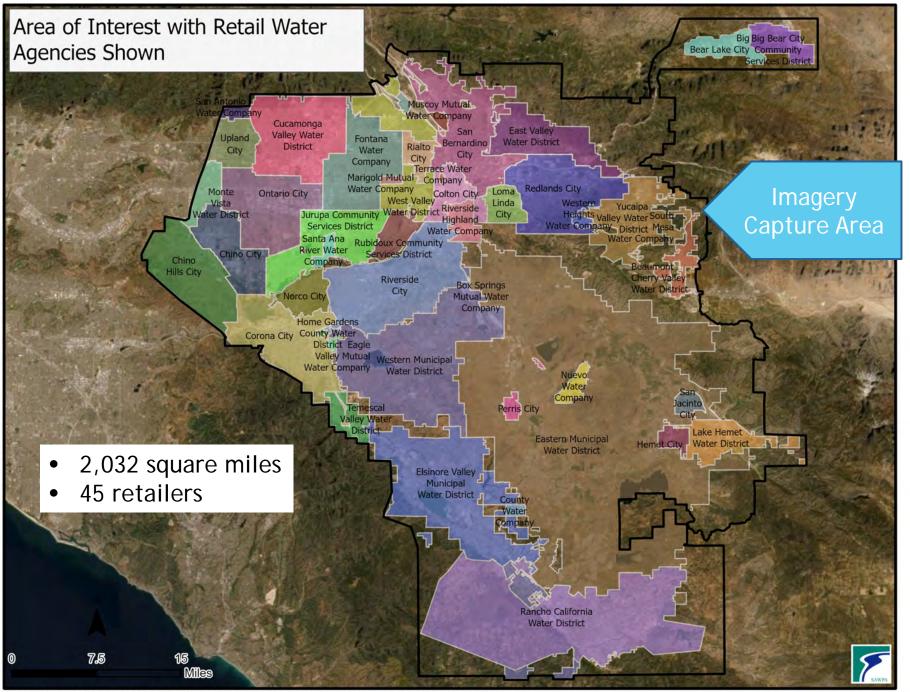
- Utilize it for Bureau of Reclamation analysis that will create outdoor water budgets,
- Utilize it for residential budgets, as well as CII budgets going forward,
- Utilize it for habitat and vegetation mapping, and
- Utilize it for water agency (including flood control) planning and engineering departments.
- ► The imagery will be available to the member agencies, in addition to being available for the Project.

Assembly Bill 1668

Provides for the use of alternative sources of data if alternative sources are shown to be as accurate as, or more accurate than, the data provided by the department.

Request for Proposals Developed

- Similar to 2015 RFP for high resolution watershed imagery
 - Asked for prices for a range of different resolutions including 3-inch and 12-inch pixels.
- Major changes from 2015 RFP:
 - Just upper watershed as OC is covered by SCAG project,
 - Flight paths to be centered around retail water agencies,
 - Elevation deliverables that allow for slope adjustments, and
 - Web-based dashboard to QA/QC imagery after its flown.
- RFP Coordination by SAWPA
 - Coordinated with water conservation advisory group and informed GIS and planning managers of SAWPA member agencies, as well as US Bureau of Reclamation.



P:\projects\Prop1SAWPA\UpperWatershedProposalMap\UpperWatershedProposalMap.aprx LoFlightPathUW SW-3014

Contract Deliverables

- Flight Plan
- Project Control Report
- Metadata Report
- Initial Raster Imagery (not orthorectified) <</p>
- Final GEOTIFF tiles
- Compression files (ECW)
- ► Elevation calculation deliverables
- Bi-weekly updates
- Four meeting updates (two to Advisory Group, two to PA 22 Committee)

Available via web-portal that member agencies have access too

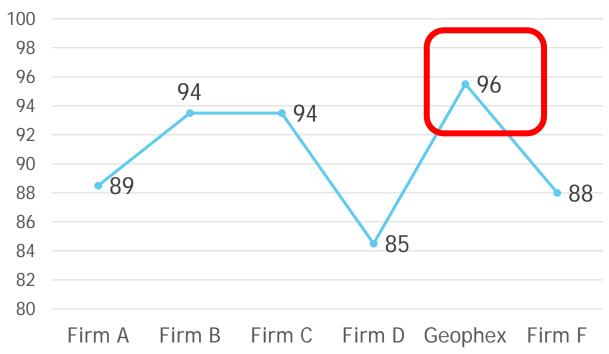
Major deliverables, used for imagery analysis

Proposals Received

- ► Eagle View,
- Digital Mapping Inc.,
- Geophex,
- Sanborn,
- Surveying & Mapping LLC, and
- ► TetraTech.

Proposals Ranking

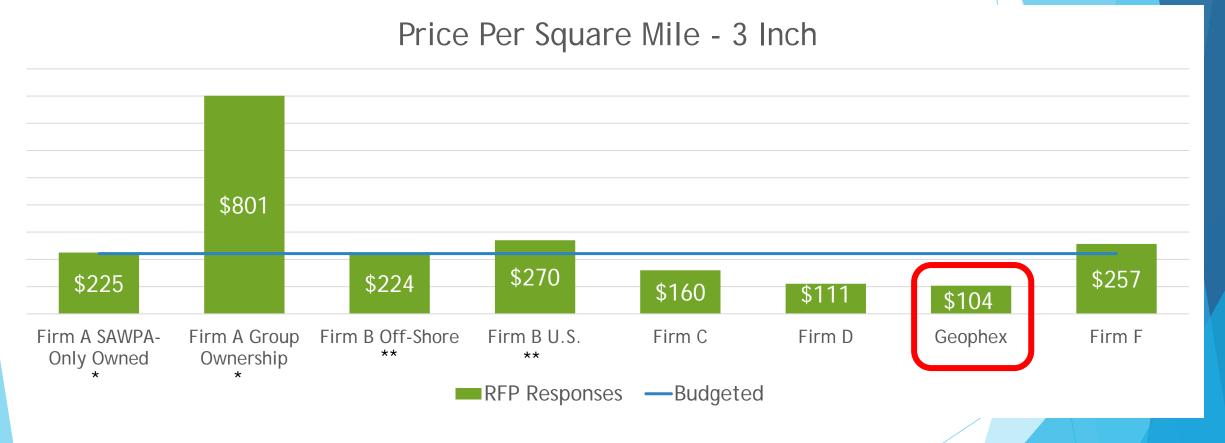




Proposal Criteria Include:

- 1. Qualifications,
- 2. Quality of Proposal
- 3. Price
- 4. Schedule

Recommend Firm vs. Budget



^{*}SAWPA would only own data (i.e. not transfer it to member agencies without additional fee) unless higher Firm A price is paid.

^{**}Off-Shore vs. U.S. pricing reflects the difference between quality control being performed overseas vs. in the U.S. for Firm B.

Invoicing to SAWPA Member Agencies Using Approved Ratios

Agency*	Proportion Approved by PA 22 Committee	Geophex Contract Costs Using the Proportions
EMWD	29%	\$60,273
IEUA	22%	\$45,420
SBVMWD	21%	\$43,201
WMWD	29%	\$61,460
Total	100%	\$210,353

^{*}OCWD is not shown as they are acquiring imagery through SCAG for Orange County's portion of watershed.

About Geophex



- 28 years of experience in aerial mapping,
- Various California clients including County of Orange, Mojave Water Agency, San Diego Port Authority, and City of Roseville,
- Experience in orthophotography, field surveying, elevation modeling, and LiDAR, and
- Performed similar project for Santa Ana River Watershed in Summer 2015.

Geophex Schedule - 3 Inch Aerial Imagery

Project Phase	April	May	June	July	Aug	Sept	Oct	Nov	Dec
Project Start-up									
Ground Control									
Air Photo Acquisition									
Internal Air Photo Imagery Review and Quality Confirmation									
Online Air Photo Review Portal for SAWPA									
Raw Air Photo Post Proc. to Lvl02									
Aerial Triangulation									
Raw Air Photo Color Balance and generation of Ivl03 non-proprietary TIFF imagery									
Orthorectifications / QC									
Orthophoto Deliveries									
Project Wrap-up									

Elevation Deliverables

- Not proposing to move forward with elevation deliverables at this time,
- No major interest by SAWPA member agencies and MWDOC currently, and
- Have option to come back later to PA 22 Committee to execute contract.

Recommendation

Authorize the General Manager to execute a contract with Geophex Ltd. in the amount of \$210,353 for three-inch resolution aerial imagery.